

# Northern Area Planning Committee

3<sup>rd</sup> August 2022

#### 7a) PL/2021/03928 - Poppy House, Barnes Green, Brinkworth, Chippenham, SN15 5AQ

Formation of arena: erection of stables: vehicular access and parking area: change of use of land to equestrian use **Recommendation: Approve with conditions** 





Site Location Plan

Aerial Photography





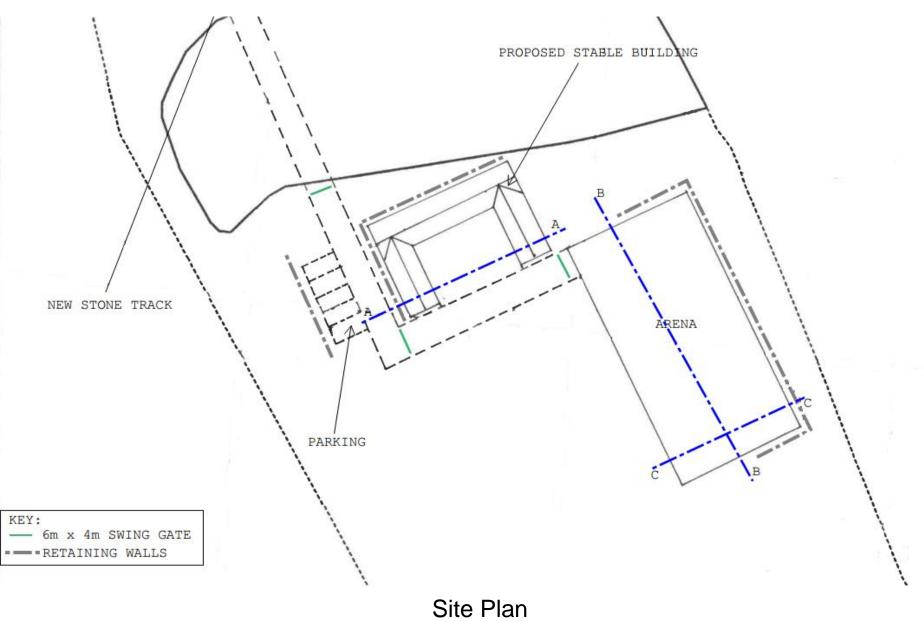


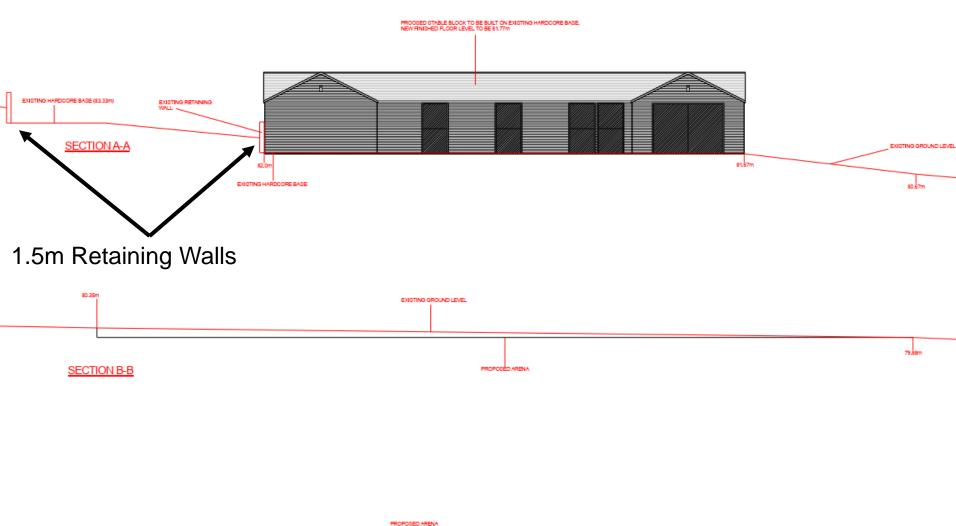




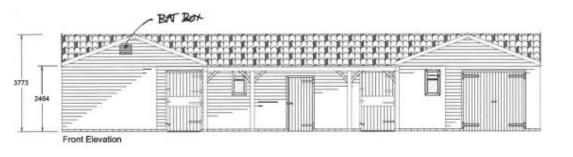




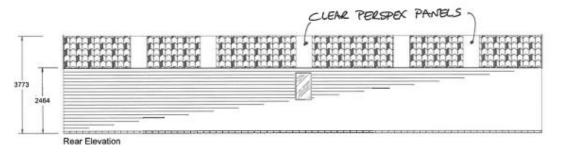


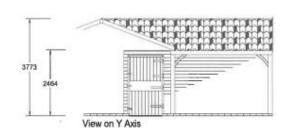


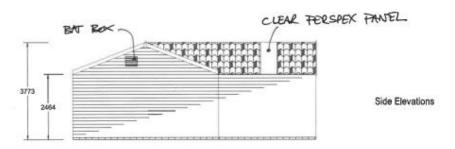


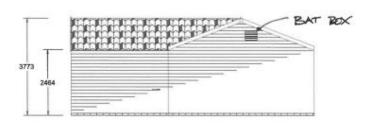












#### 7c) PL/2021/10793 - Winkworth Gate, The Street, Lea, Malmesbury, SN16 9PQ

Proposed new dwelling and associated works

**Recommendation: Approve subject to conditions** 

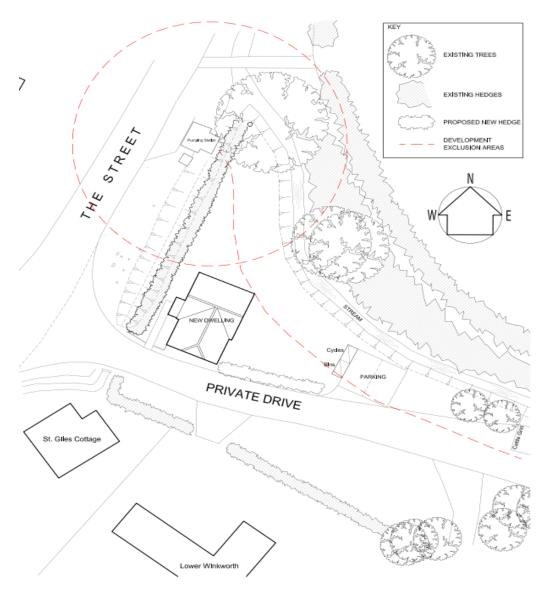




Site Location Plan

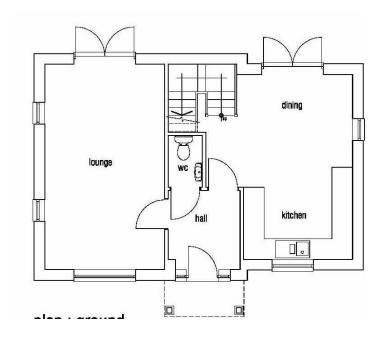
Aerial Photography

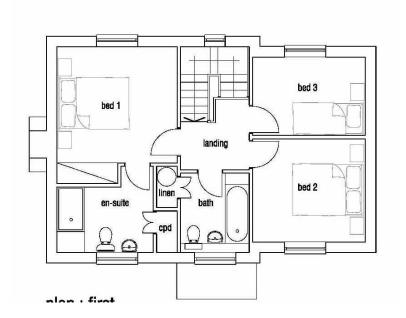
## Site Layout Plan



# **Proposed Floor plans**







Proposed ground floor plan

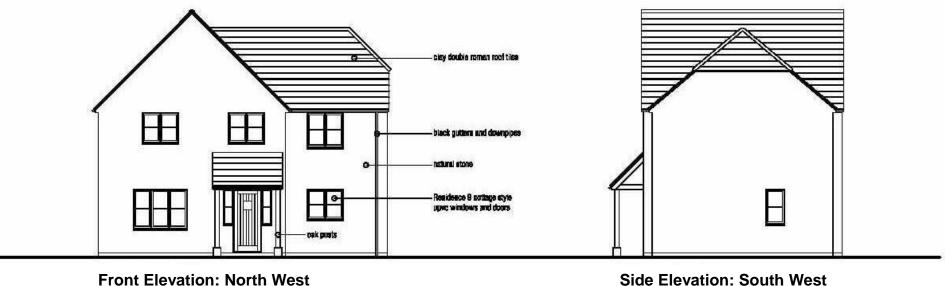
Proposed first floor plan

# **Proposed Elevations**



**Street View Elevation in context** 

# **Proposed Elevations**



**Front Elevation: North West** 



**Rear Elevation: South East** 

**Side Elevation: North East** 





Access to application site

**Application site** 



Access to application site



Application site





Application site

Application site



Rear of application site



Opposite application site



View exiting application site



**Exiting application site** 





Street view to application site

**Dwelling facing application site** 





School adjacent application site

School adjacent application site





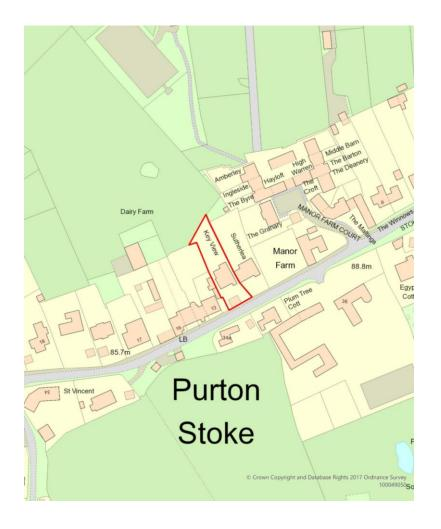
School adjacent application site

View facing application site and surrounding development

#### 7d) PL/2022/01974 - Key View, Stoke Common Lane, Purton Stoke, SN5 4JG

First floor extension to side and single storey extension to the rear

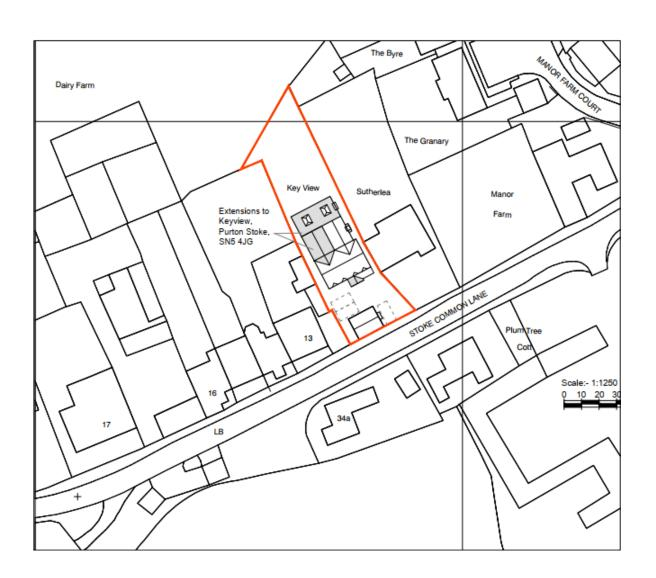
**Recommendation: Approve Subject to Conditions** 





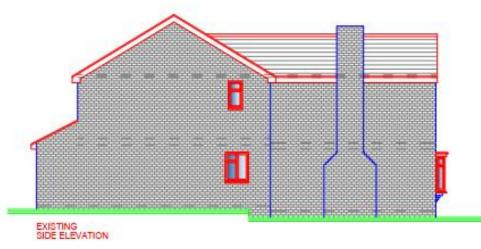
Site Location Plan

Aerial Photography

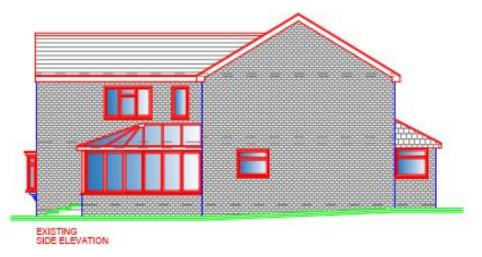


Proposed Block Plan



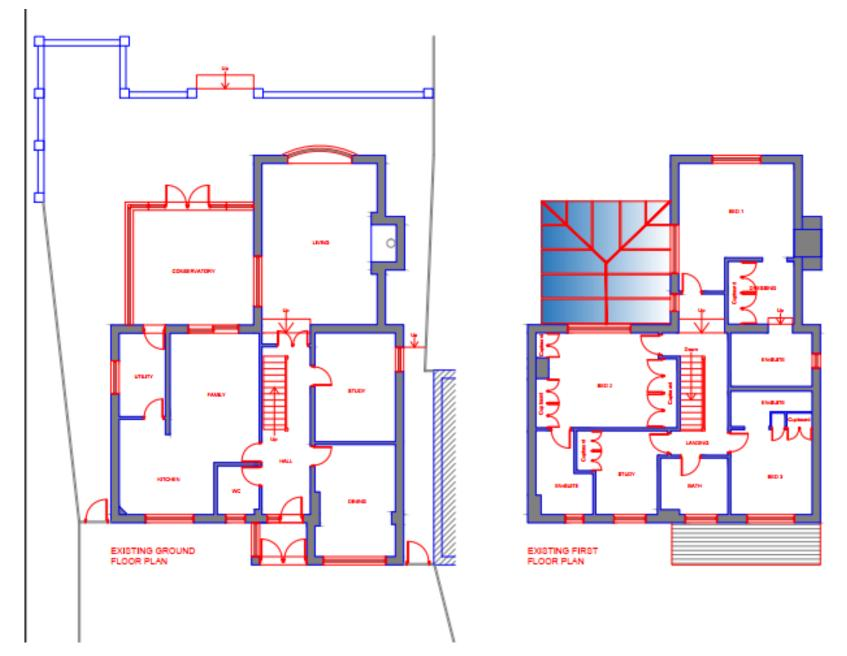




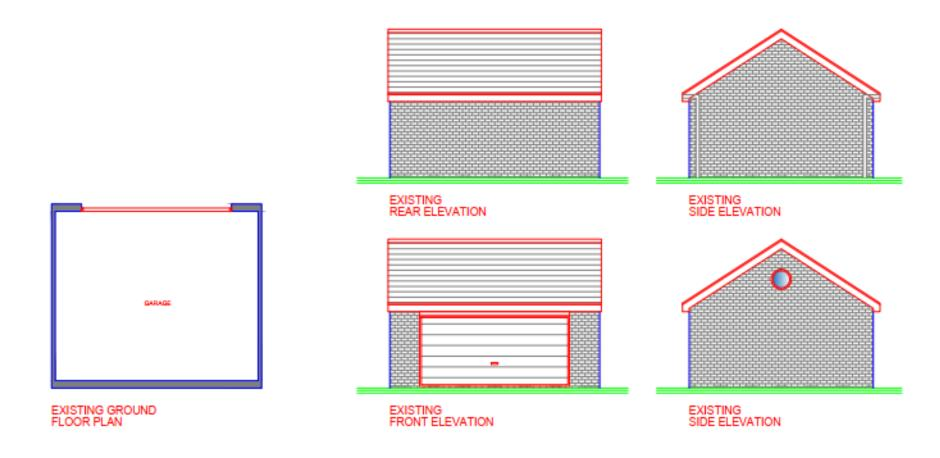


**Existing Elevations** 

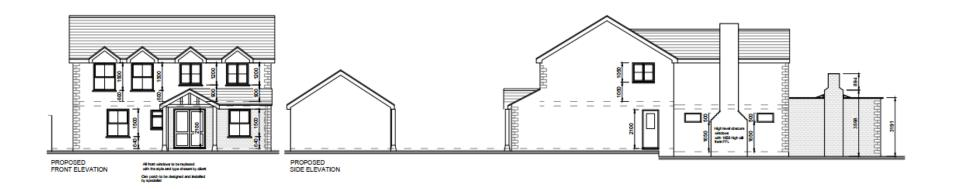




**Existing Floor Plans** 

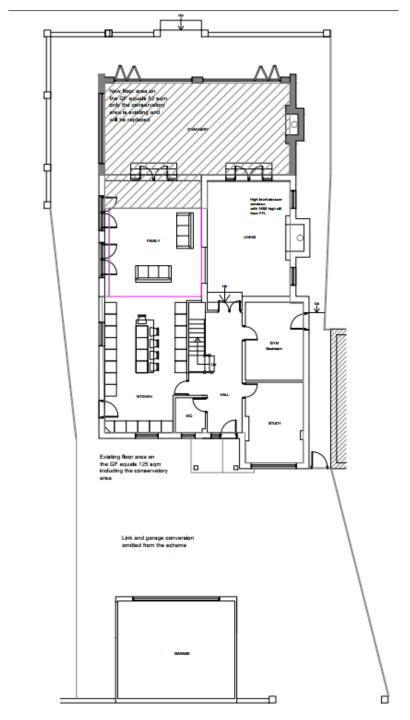


# **Existing Garage**

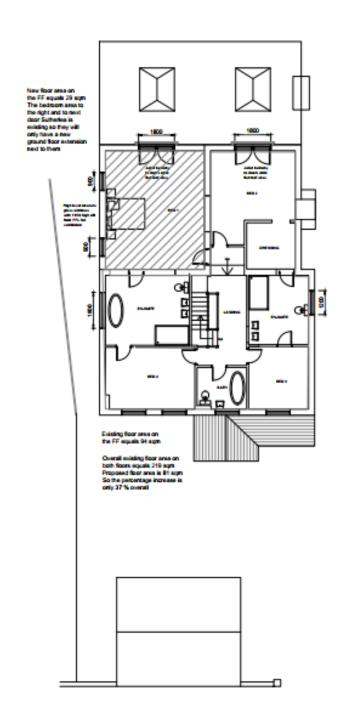




**Proposed Elevations** 



**Proposed Ground Floor** 



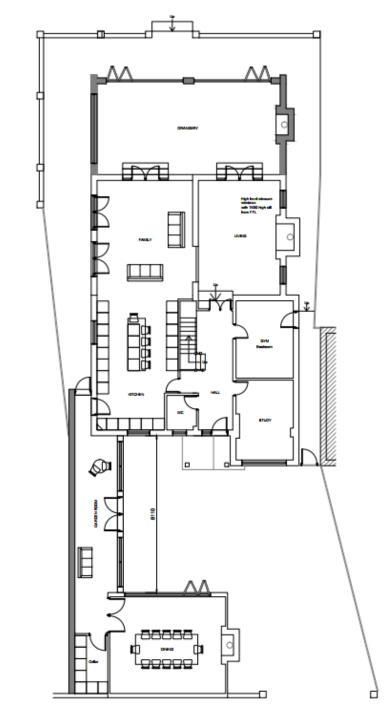
**Proposed First Floor** 








## PL/2021/05198 Elevations Refused



PL/2021/05198 Ground Floor Refused



**Aerial View** 





## **Street Scene**







Rear Elevations













View from Adjacent Dwelling to West













#### 7b) PL/2021/05209 - Land South of Filands, Malmesbury

Erection of 70 no. dwellings with public open space and associated infrastructure, approval of reserved matters (scale, layout, landscaping and external appearance) pursuant to outline application ref: 19/11569/OUT

**Recommendation: Approve Subject to Conditions** 

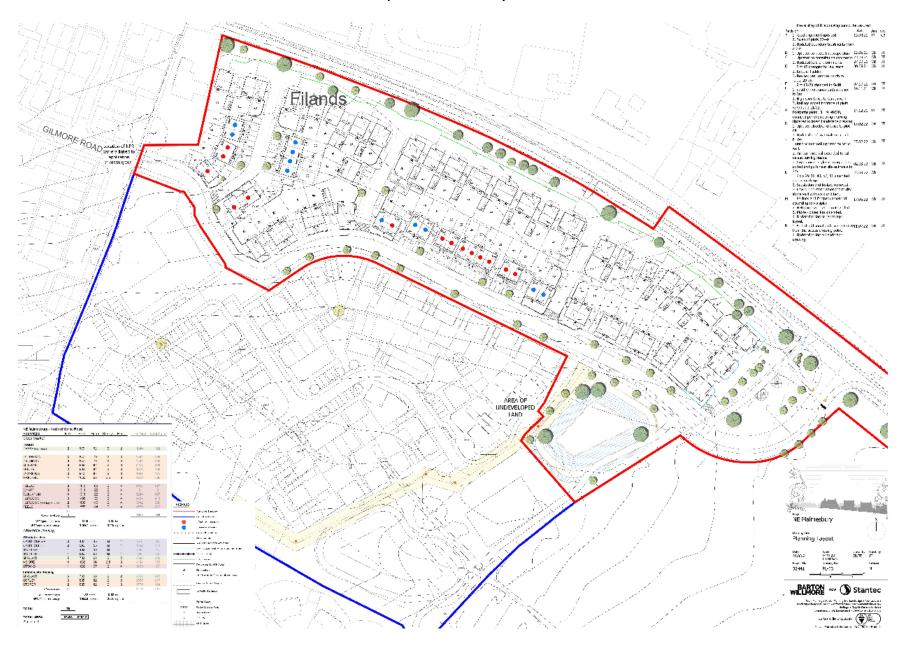




Site Location Plan

Aerial Photography

#### **Proposed Site Layout**



#### Outline Permission 19/11569/OUT – Illustrative Layout




# Open Space Layout



## Site Landscaping Plan Overview









#### **Ecological Mitigation**



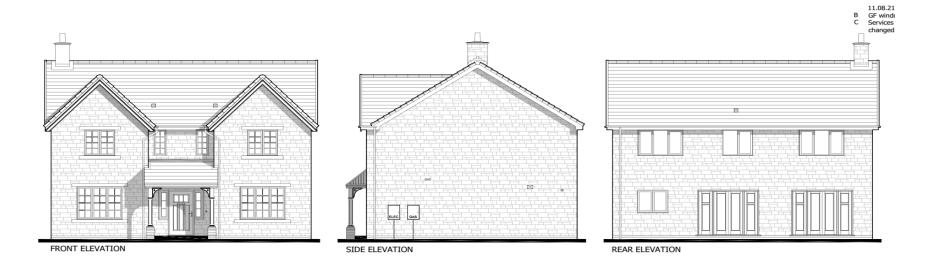
## Drainage Strategy 1



# Drainage Strategy 2

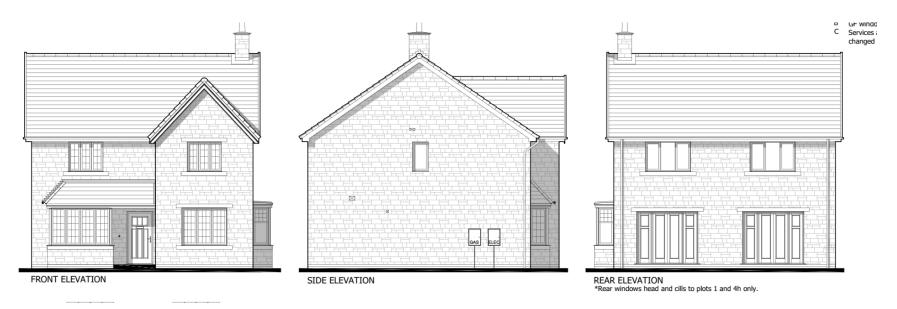


## House Types - Examples





#### House Types - Examples





C Services added & materials note 24.02.22 PL

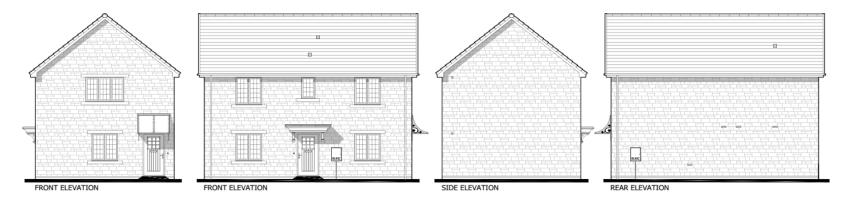
#### House Types - Examples



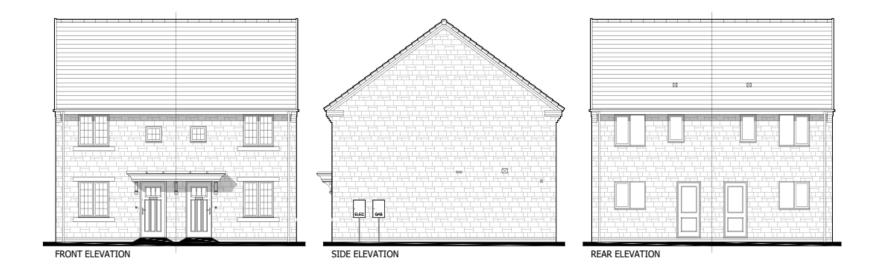
C Services added & materials note changed



## Affordable Housing Types - Examples



Plot Numbers: 69-70



#### **Street Elevations**

- 2. Purches revised and cill bandings
- Princes revest and cit barbang added
  Removal of Sandolf Dark Tile, changed to Sandoft Tuscan Clay
  Updated to latest P.-03



#### STREET ELEVATION AA



#### STREET ELEVATION BB



STREET ELEVATION CC



# Northern Area Planning Committee

3<sup>rd</sup> August 2022